# Update on West-Wide Hydrologic Forecasting at the University of Washington

Alan Hamlet

Andy Wood
Dennis P. Lettenmaier

Department of Civil and Environmental Engineering

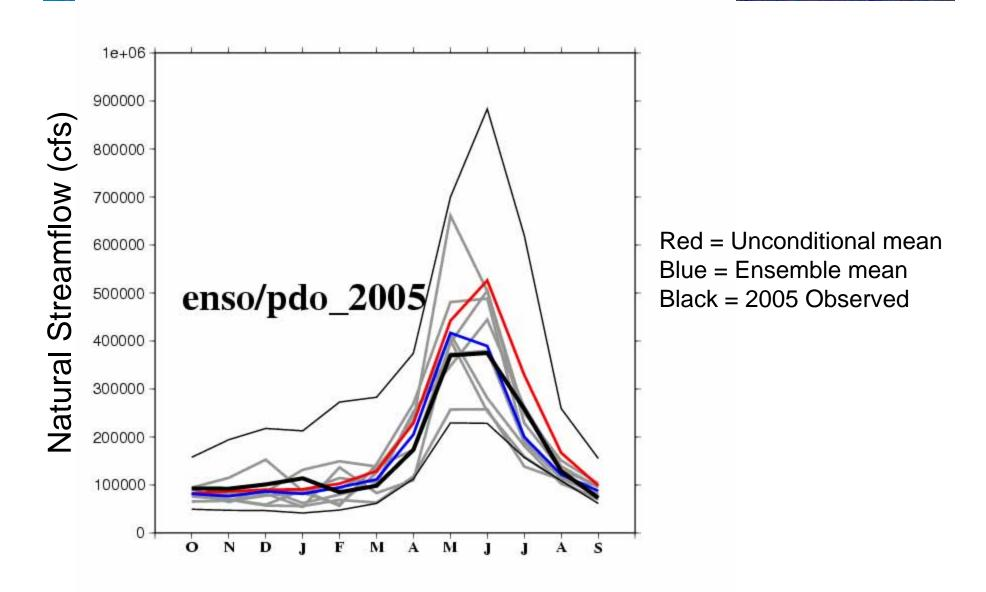


for

2006 NOAA Climate Prediction Applications Science Workshop

March 21-25, 2006, Tucson

Bias Corrected Long Range Streamflow Forecast for the Columbia River at The Dalles Nino3.4 index between 0.2 and 1.2 and warm PDO (interannual)



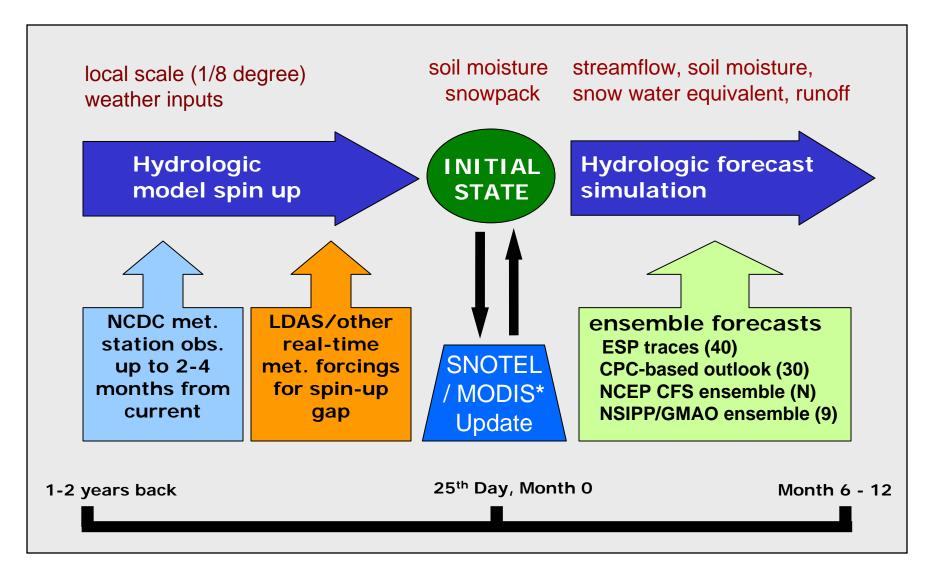
### **Presentation Outline**

### 1. Introduction: UW Experimental Hydrologic

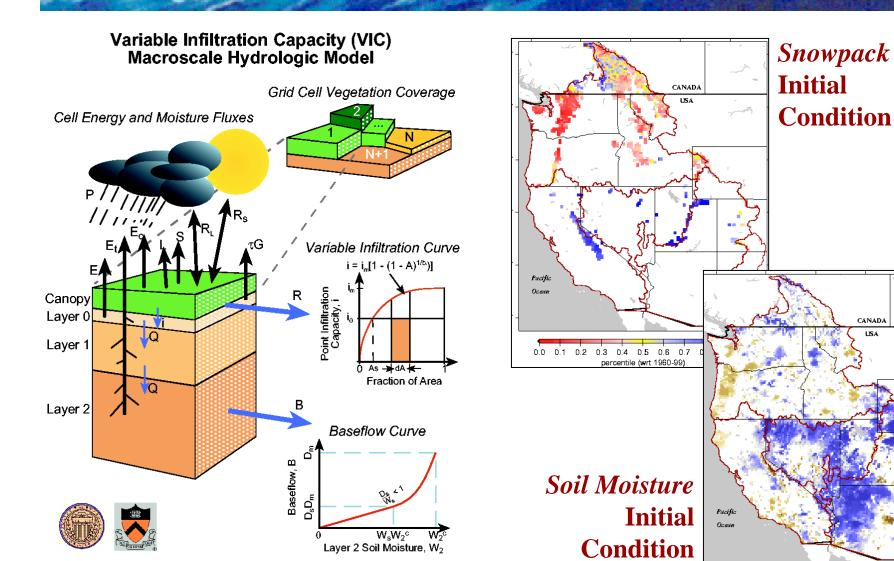
### **Forecasting System**

- 2. Water Year 2006: Current Conditions and Outlook
- 3. Current research activities:
  - ➤ Multi-model forecast approach
  - Daily nowcast update (from SW Monitor)
  - ➤ Interaction with NRCS Water & Climate Center
  - Basin-average water balance analyses
  - Pilot basin operational efforts

# **Experimental W. US Hydrologic Forecast System**



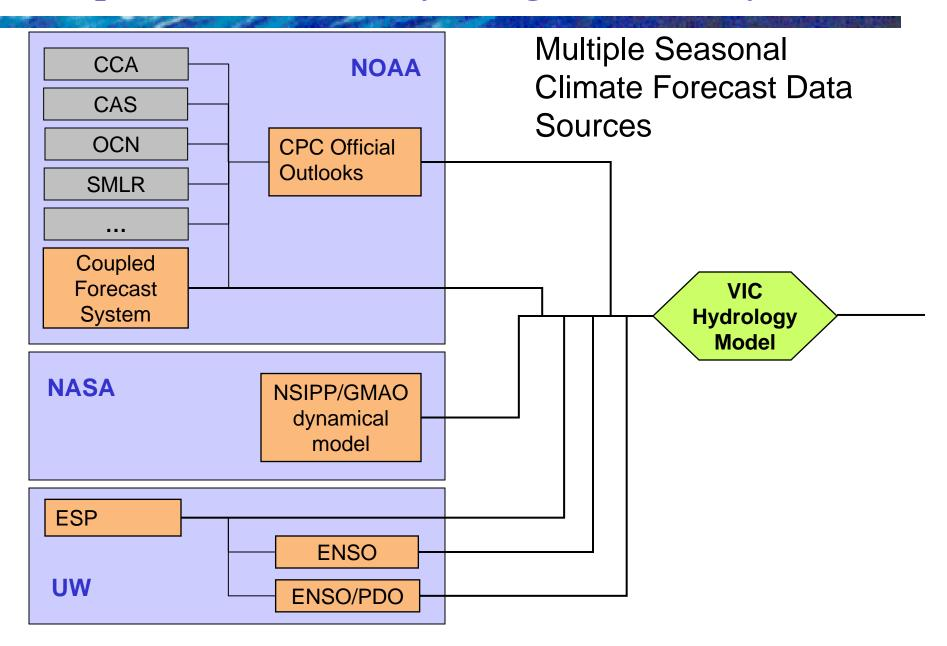
# **Experimental W. US Hydrologic Forecast System**



0.0 0.1 0.2 0.3

0.4 0.5 0.6 0.7 0.8 0.9

# Experimental W. US Hydrologic Forecast System



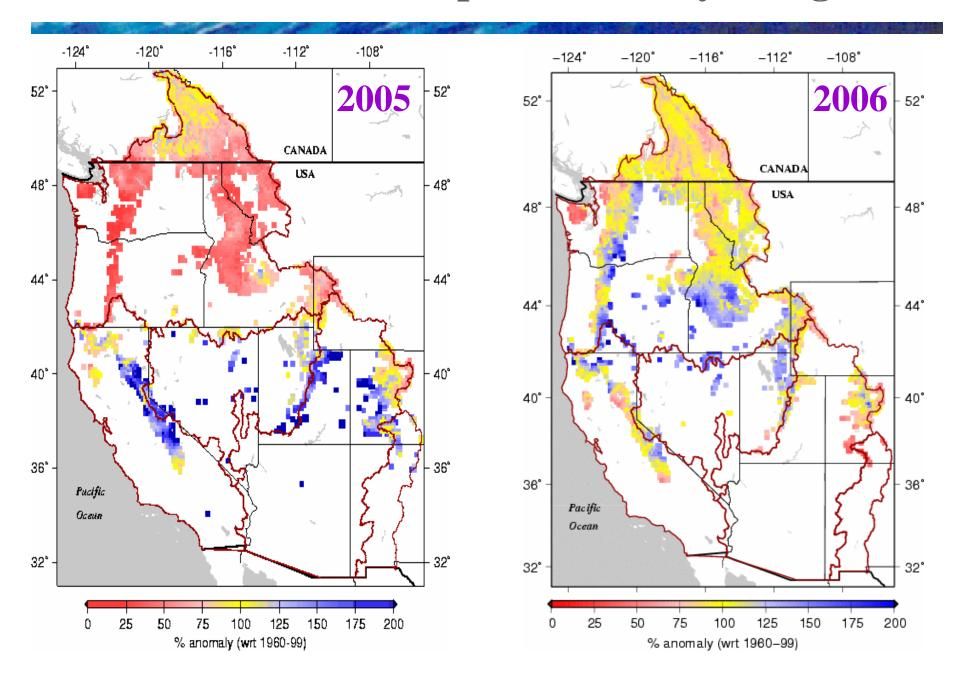
### **Presentation Outline**

1. Introduction: UW Experimental Hydrologic Forecasting
System

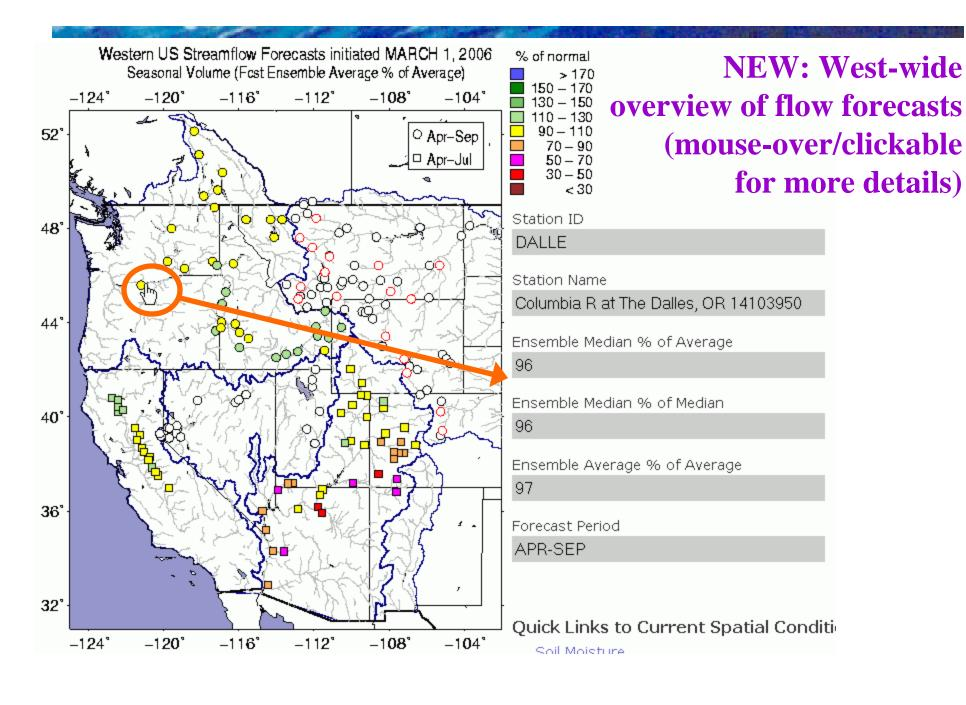
### 2. Water Year 2006: Current Conditions and Outlook

- 3. Current research activities:
  - Multi-model forecast approach
  - Daily nowcast update (from SW Monitor)
  - ➤ Interaction with NRCS Water & Climate Center
  - Basin-average water balance analyses
  - Pilot basin operational efforts

# **SWE:** MAR-1 compared with 1 year ago



### **Streamflow: MAR-1 Forecast for 2006**

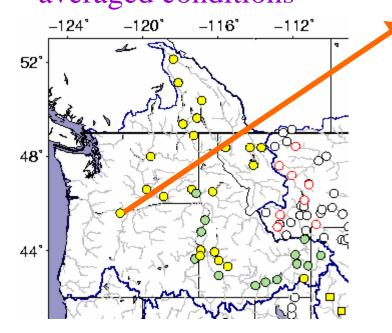


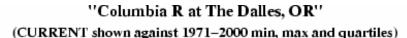
### **Presentation Outline**

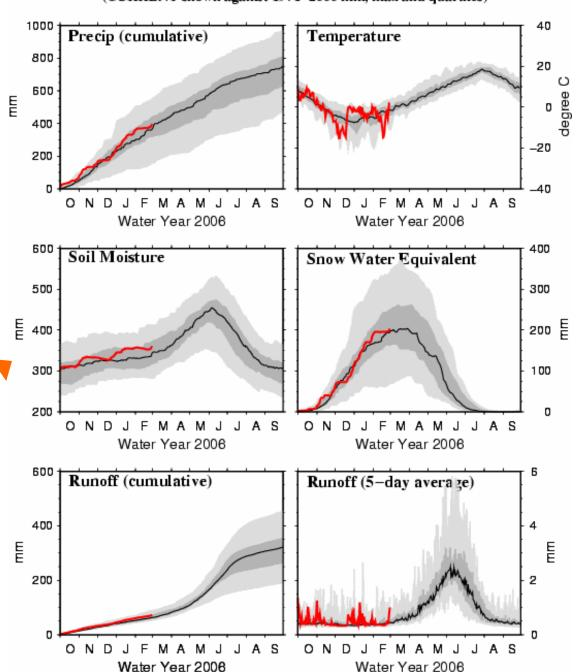
- 1. Introduction: UW Experimental Hydrologic Forecasting
  System
- 2. Water Year 2006: Current Conditions and Outlook
- 3. Current research activities:
  - Daily SWE observation west-wide roundup
  - Multi-model forecast approach
  - Daily nowcast update (from SW Monitor)
  - ➤ Interaction with NRCS Water & Climate Center
  - Basin-average water balance analyses
  - Pilot basin operational efforts

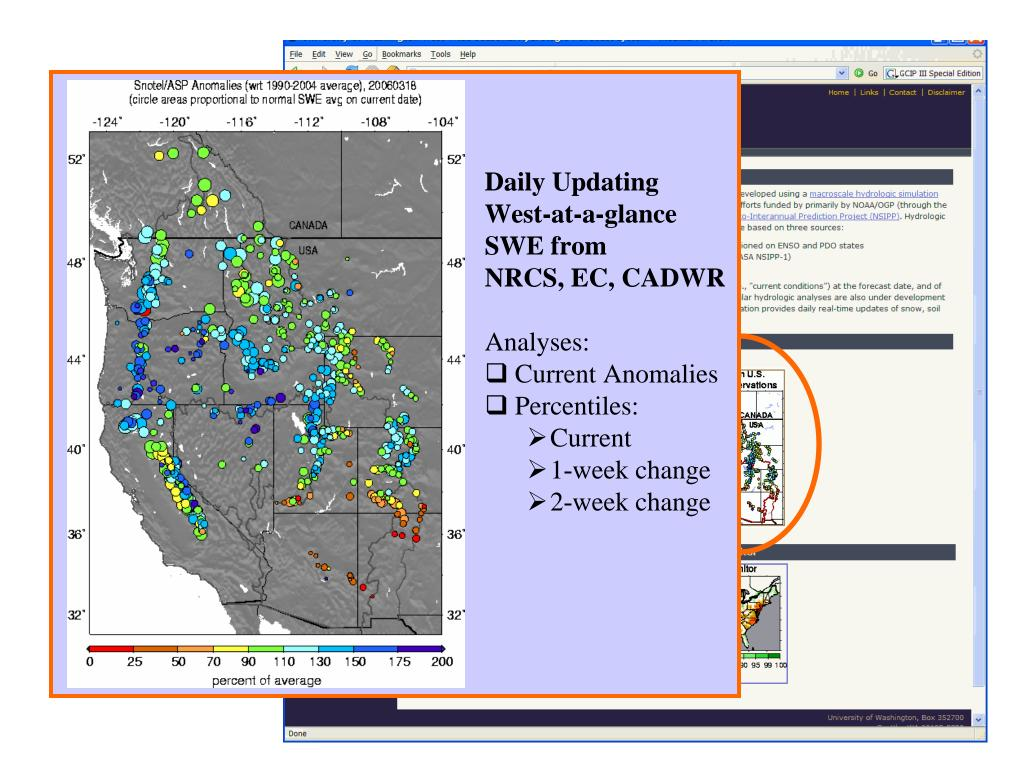
# Current Activities: added Basin-average water balance analyses

Now clicking the stream flow forecast map also accesses current basinaveraged conditions

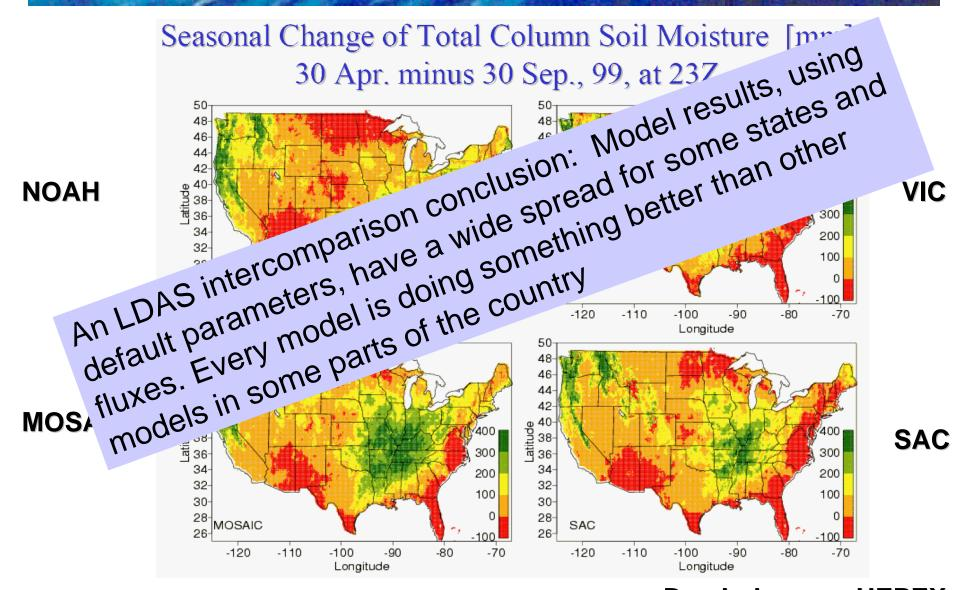








# **Current Activities:** Multi-model forecasts

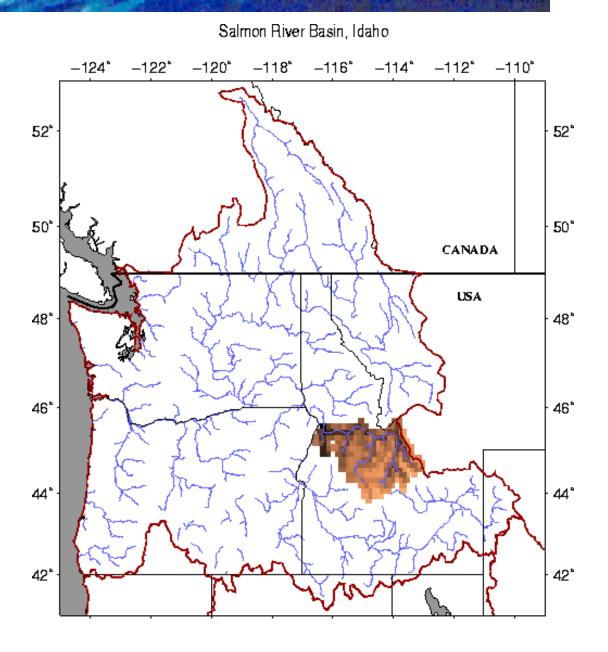


Dag Lohmann, HEPEX

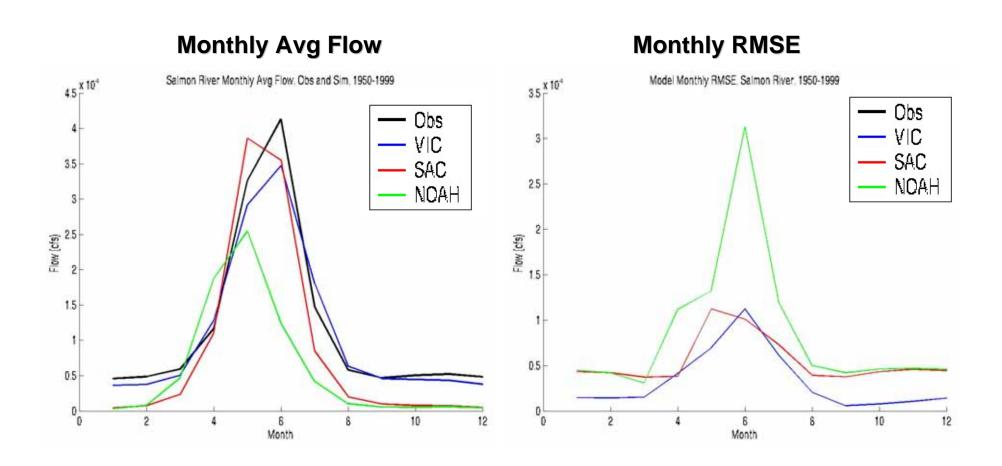
### **Current Activities:** Multi-model forecasts

#### **Test Case**

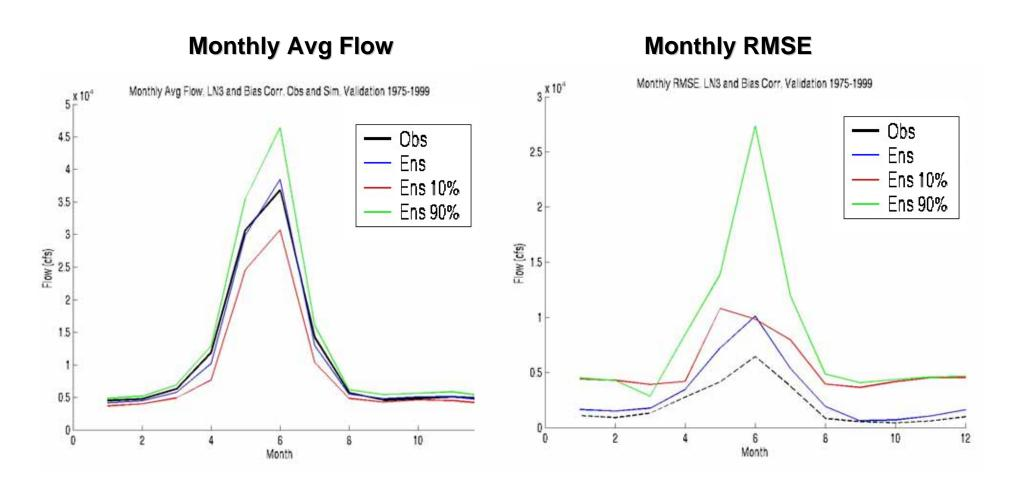
- Salmon River basin (upstream of Whitebird, ID)
- retrospective (deterministic evaluation):
  - 25 year training20 year validation

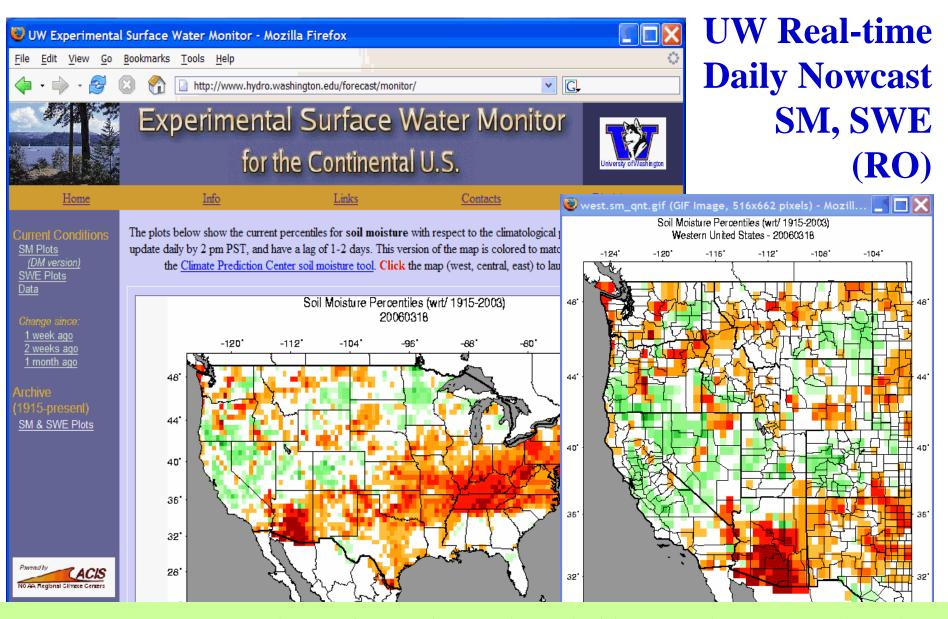


# **Individual Model Results**



## Multi-model ensemble results: flow and error





We are currently migrating the daily update methods to the west-wide forecast system (1/8 degree)

### **Current Activities:** Interaction with NRCS NWCC

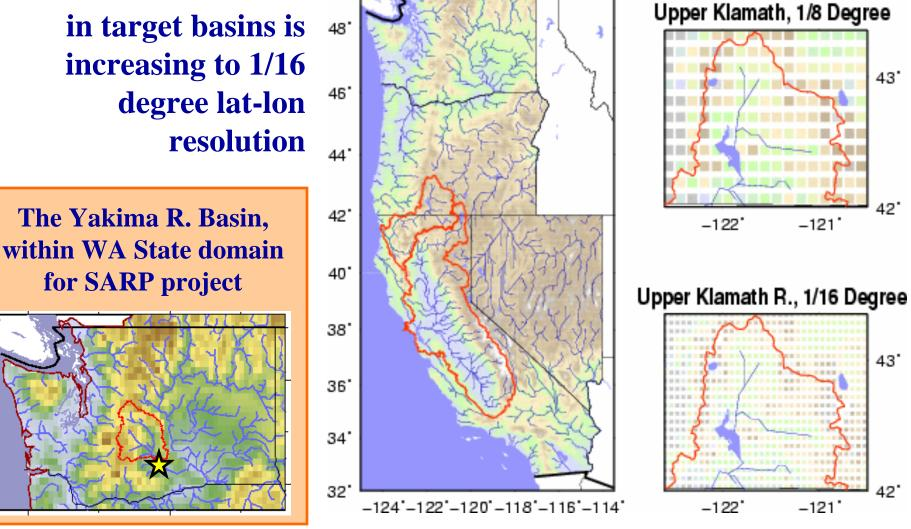
Since last year, we have exchanged nowcast/forecast results with the NRCS National Water and Climate Center (head: Phil Pasteris)

Under a Memorandum of Understanding between NRCS & UW
UW provides forecast results and data as NRCS requests
□ NRCS provides access to stream flow and climate data (primarily via NOAA ACIS)
□ NRCS has created a place for links to "experimental water supply forecasts" from its official website. Currently the UW is the only one, and they would like more!
■ We generally attempt to schedule a "pre-forecast" conference call just prior to NRCS coordination of forecasts with NWS RFCs, in which we summarize our forecast outlooks and compare notes.
☐ In addition, there is a fair amount of informal exchange.

## **Current Activities:** Pilot basin operational efforts

Western 4-State 16th Degree Modeling Region

For both projects, model resolution



# **Questions?**

### Websites:

www.hydro.washington.edu / forecast / westwide /

www.hydro.washington.edu / forecast / monitor /

### Email:

Andy Wood: aww@u.washington.edu